Lake Elmo Airport Joint Airport Zoning Board (JAZB)



23 January 2020 Public Hearing – Draft Airport Zoning Ordinance Overview

- Purpose & Goals
- Overview of the Draft Airport Zoning Ordinance
- Next Steps

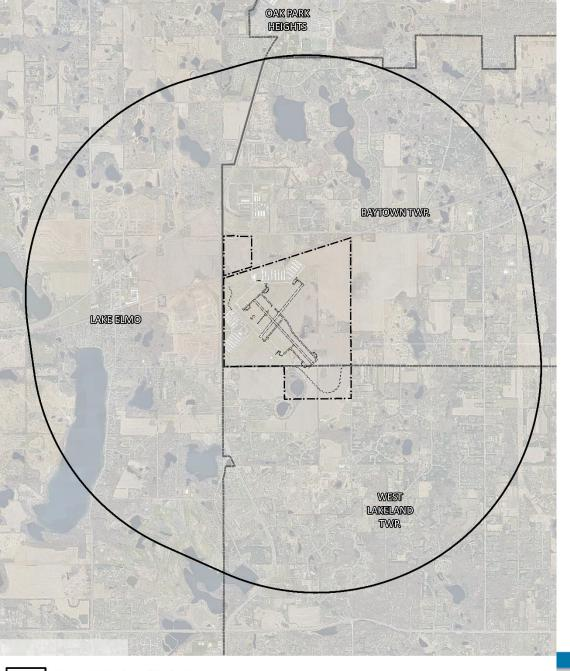
Terminology Key:

- JAZB = Joint Airport Zoning Board
- MnDOT = Minnesota Department of Transportation, Office of Aeronautics
- FAA = Federal Aviation Administration
- 21D = Airport Code for Lake Elmo Airport



- Purpose & Goals
- Overview of the Draft Airport Zoning Ordinance
- Next Steps





JAZB Purpose & Goals

LAKE ELMO AIRPORT JOINT AIRPORT ZONING BOARD (JAZB) MEMBERS

CH	AIR	
Richard Weyrauch		
Township Supervisor		
Baytown Township		
4020 McDonald Drive North		
Stillwater, MN 55082		
rick.weyrauch@baytownmn.org		
ph: 651-303-9165		
BAYTOWN TOWNSHIP		
Kent Grandlienard	John Hall	
Township Supervisor	Township Supervisor	
Baytown Township	Baytown Township	
4020 McDonald Drive North	4020 McDonald Drive North	
Stillwater, MN 55082	Stillwater, MN 55082	
kent.grandlienard@baytownmn.org	john.hall@baytownmn.org	
ph: 651-430-1142	ph: 651-439-8988	
LAKE ELMO		
Justin Bloyer	Ken Roberts	
Council Member	Planning Director	
City of Lake Elmo	City of Lake Elmo	
3880 Laverne Avenue North	3880 Laverne Avenue North	
Lake Elmo, Minnesota 55042	Lake Elmo, Minnesota 55042	
jblover@lakeelmo.org	kroberts@lakeelmo.org	
ph: 651-334-9721	ph: 651-747-3912	
	(HEIGHTS	
Mary McComber	Mike Liljegren	
Mayor	Council Member	
City of Oak Park Heights	City of Oak Park Heights	
14168 Oak Park Blvd. N	14168 Oak Park Blvd. N	
Oak Park Heights, MN 55082	Oak Park Heights, MN 55082	
marymccomber@aol.com	liljegrens@comcast.net	
ph: (651) 351-7879	ph: (651) 351-2742	
Jim Kremer (Alternate)		
Resident		
City of Oak Park Heights 14168 Oak Park Blvd, N		
Oak Park Heights, MN 55082		
mbjim87@gmail.com		
ph:		
	ND TOWNSHIP	
Dave Schultz	Mary Vierling	
Township Supervisor	Citizen	
West Lakeland Township	West Lakeland Township	
P.O. Box 447	P.O. Box 447	
Lake Elmo, MN 55042	Lake Elmo, MN 55042	
dschultz6816@comcast.net	sonny jim@msn.com	
ph: 651-436-6816	ph: n/a	
Daniel Kyllo (Alternate)	Brian Krafthefer (Alternate)	
Board Chairman	Citizen	
West Lakeland Township	West Lakeland Township	
P.O. Box 447	P.O. Box 447	
Lake Elmo, MN 55042	Lake Elmo, MN 55042	
dan.kyllo@westlakeland.govoffice2.com	krafthefer@aol.com	
ph: 651-436-1134	ph: n/a	

MAC		
Rick King	Rodney Skoog	
MAC Board Chairman	District F Commissioner	
Thomson Reuters	4881 Morehead Ave.	
610 Opperman Drive - Mail D5-N1349	White Bear Lake, MN 55110	
Eagan, MN 55123	Rodney.Skoog@mspmac.org	
rick.king@thomsonreuters.com	_	
ph: 651-848-7819		
Joe Harris (Alternate)	Kelly Gerads (Alternate)	
Director, Reliever Airports	Assistant Director, Reliever Airports	
Metropolitan Airports Commission	Metropolitan Airports Commission	
6040 28th Avenue South	6040 28th Avenue South	
Minneapolis, MN 55450	Minneapolis MN 55450	
Joe.Harris@mspmac.org	Kelly.Gerads@mspmac.org	
ph: 651-224-4306	ph: 612 726-8142	
BOARD SECRETARY	PROJECT MANAGER	
Kristin Berwald	Neil Ralston	
Administrative Assistant	Airport Planner	
Metropolitan Airports Commission	Metropolitan Airports Commission	
6040 28th Avenue South	6040 28th Avenue South	
Minneapolis, MN 55450	Minneapolis, MN 55450	
Kristin.Berwald@mspmac.org	neil.ralston@mspmac.org	
ph: 612-726-8144	ph: 612-726-8129	
MAC STAFF SUPPORT		
Bridget Rief	Evan Wilson	
Vice President, Planning & Development	Senior Attorney	
Metropolitan Airports Commission	Metropolitan Airports Commission	
6040 28th Avenue South	6040 28th Avenue South	
Minneapolis, MN 55450	Minneapolis, MN 55450	
bridget.rief@mspmac.org	evan.wilson@mspmac.org	
ph: 612-725-8371	ph: 612-794-4465	

Airport Zoning Study Area

0 1,300 2,600 5,200 Feet

JAZB Purpose & Goals

Through a collaborative process, the JAZB seeks to develop an airport zoning ordinance that achieves a balance between providing for a reasonable level of safety while allowing for compatible community development.



JAZB Goals

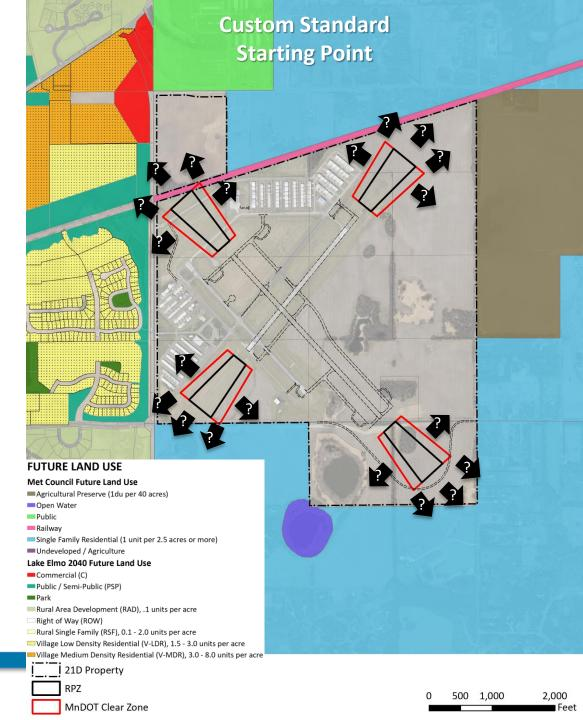
- Develop an Airport Zoning Ordinance for review and approval by the MnDOT Commissioner of Transportation
- Subsequent adoption of the Airport Zoning Ordinance by the JAZB and then local municipalities
- Ensure that the Airport Zoning Ordinance is developed in a manner that includes meaningful stakeholder engagement

- Purpose & Goals
- Overview of the Draft Airport Zoning Ordinance
- Next Steps




Custom Standard Factors

- Location of the airport, the surrounding land uses, and the character of neighborhoods in the vicinity of the airport
- 2. Airport's type of operations and how the operations affect safety surrounding the airport
- 3. Accident rate at the airport compared to a statistically significant sample, including an analysis of accident distribution based on the rate with a higher accident incidence
- 4. Planned land uses within an airport hazard area, including any applicable platting, zoning, comprehensive plan, or transportation plan
- 5. Any other information relevant to safety or the airport





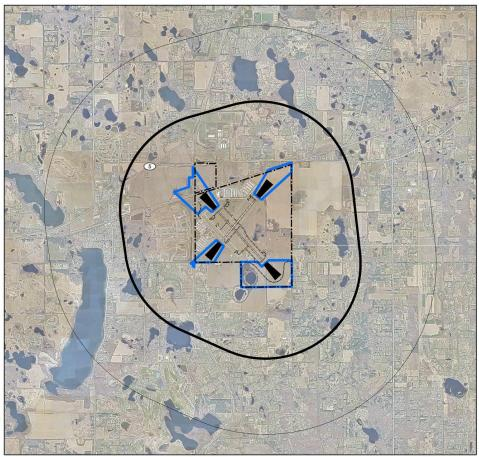
21D Airspace Zones A - Index Sheet





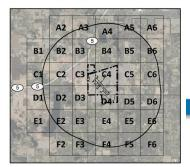
Height Limitations (Section IV)

> Land Use Limitations (Section V)



21D Safety Zones SZ - Index Sheet





B5

04.1 D5 D6

C2 C3 C4 C5

E2 E3 E4 E5

F2 F3 F4 F5 F6

D2 D3

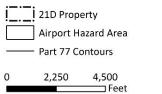
D1



E1

21D Airspace Zones

A - Index Sheet



Airspace Zone (Height)

Height limitations imposed by Zoning Ordinance

Based on FAA Airspace criteria

- Limits the height of structures and vegetation (trees) under airspace surfaces
- Penetrations to the Airspace Zones will require a variance issued by a Board of Adjustment
- Requires compliance with FAA Obstruction Evaluation
 process



21D Airspace Zones

<u> _:_</u>	21D Property
	Airport Hazard Area
	Part 77 Contours

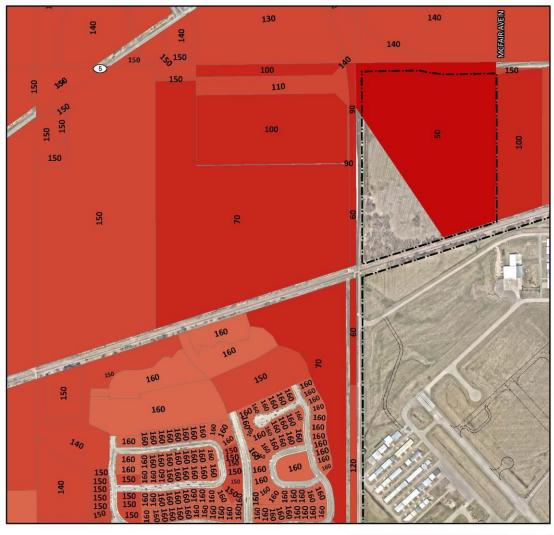
0 400 800 Feet

Airspace Zone (Height)

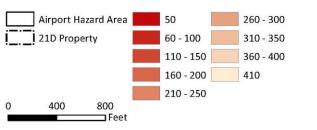
Height limitations imposed by Zoning Ordinance

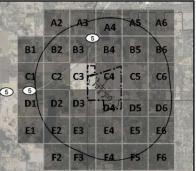
Based on FAA Airspace criteria

- Grid maps in the Draft Ordinance show airspace surface heights in 10-foot intervals
- Heights are expressed as mean sea level, not above ground level
- More specificity provided on Maximum Construction Height Without Permit maps



21D Maximum Construction Heights Without Permit MCH - C3



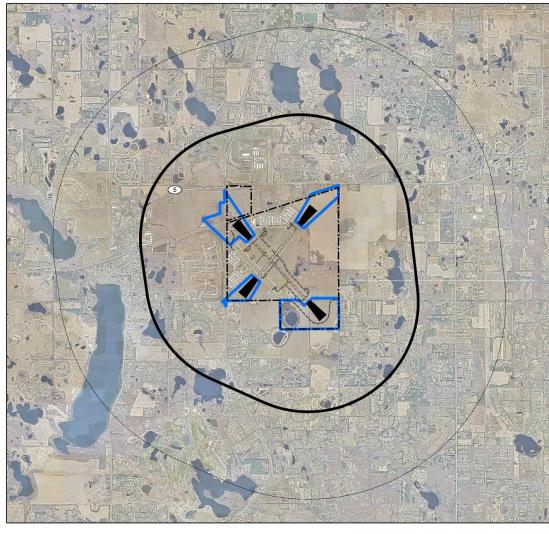


Airspace Zone (Height)

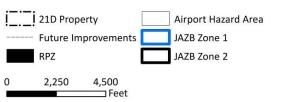
Maximum Construction Height Without Permit

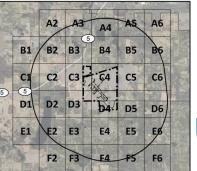
Establishes a height per parcel up to which an Airport Zoning Permit is not needed for new construction

- Used updated 1-foot airspace contours and more precise ground elevation contours
- Provides a buffer to Airspace Zones
- Heights are expressed above ground level
- Exceeding the Maximum Construction Height Without Permit will require an Airport Zoning Permit from the City Zoning Administrator



21D Safety Zones SZ - Index Sheet





Safety Zones (Land Use)

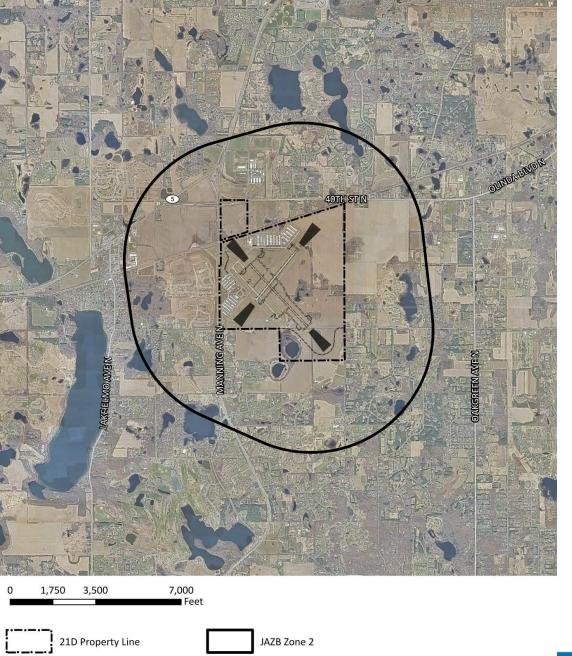
JAZB Safety Zone Overview

JAZB Safety Zone 1

- More restrictive safety zone
- Prohibits the development of buildings
- Prohibits land uses that attract assemblies of people

JAZB Safety Zone 2

- Less restrictive zone
- General land use restrictions against flight interference



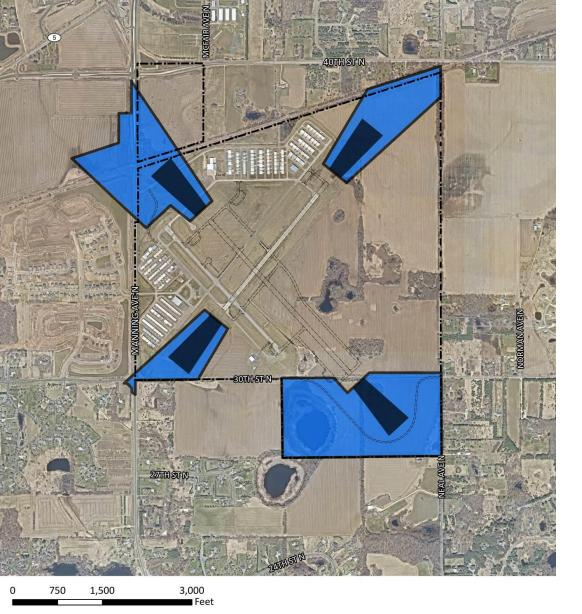
Safety Zones (Land Use)

JAZB Safety Zone 2

Black ellipsoid line

- General prohibitions against land uses that:
 - Create or cause interference with the operations of radio or electronic facilities
 - Create or causes interference with radio or electronic communications between the airport and aircraft
 - Make it difficult for pilots to distinguish between Airport lights and other lights
 - Result in glare in the eyes of pilots using the airport
 - Impair visibility in the vicinity of the airport
 - Is deemed a hazard to air navigation by FAA or MnDOT
 - Otherwise endanger the landing, taking off, or maneuvering of aircraft in the runway approach areas.
- These apply to Safety Zone 1 as well

Future Improvements



Runway Protection Zones (RPZ)

JAZB Zone 1

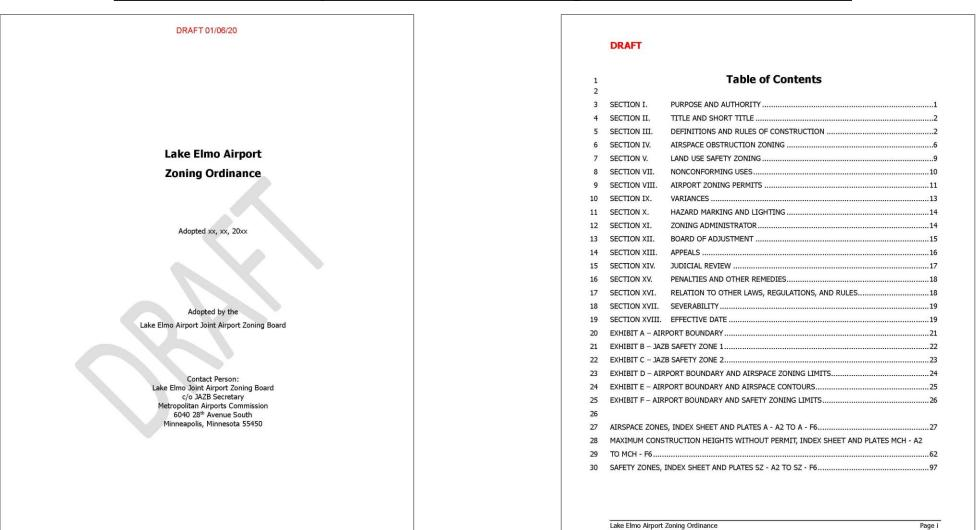
Safety Zones (Land Use)

JAZB Safety Zone 1


Blue shading

- More restrictive safety zone
 - Comprised of airport-owned property and off-airport property not guided for occupant use
- Prohibits the following:
 - Buildings
 - Exposed transmission lines and similar land use structural hazards
 - Uses that create, attract, or bring together an assembly of persons
- Allows:
 - Agricultural activities
 - Light outdoor recreation (non-spectator)
 - Vehicle parking
 - Approved aeronautical activities


21D Property Line



- Zoning Maps (Section VI)
 - Exhibits and Plates collectively make up the Airport Zoning Map
- Nonconforming Uses (Section VII)
 - Allows both nonconforming structures and nonconforming uses that are in existence at the time the ordinance becomes effective
- Airport Zoning Permits (Section VIII)
 - Permits granted by municipal Zoning Administrator
 - Applicable within Airspace and Safety Zones
 - Only required for modifications to nonconforming structures, and for existing and new structures that exceed the Maximum Construction Height Without Permit elevation.



- Variances (Section IX)
 - Variances granted by a Board of Adjustment, appointed by MAC
 - Required for use of property in violation of any provision of the Ordinance
- Zoning Administrator (Section XI)
 - Designated as the official responsible for municipal zoning in each jurisdiction
 - Duty to administer and enforce the provisions of the Ordinance
- Other Sections
 - Hazard Marking and Lighting (Section X)
 - Board of Adjustment (Section XII)
 - Appeals and Judicial Review (Sections XIII and XIV)
 - Penalties and Other Remedies (Section XV)
 - Relation to Other Laws, Regulations, and Rules (Section XVI)
 - Severability (Section XVII)



- Purpose & Goals
- Overview of the Draft Airport Zoning Ordinance
- Next Steps



Next Steps / Timeline

Next Steps

- Public comment period ends on February 7, 2020
- JAZB reviews comments submitted during public comment period
- JAZB schedules next meeting to:
 - Review public comments and proposed responses
 - Consider submittal of Draft Airport Zoning Ordinance to MnDOT for review
- Submit Draft Airport Zoning Ordinance to MnDOT



Comments can be sent to: Secretary to Lake Elmo Joint Airport Zoning Board c/o Metropolitan Airports Commission 6040 28th Avenue South Minneapolis, MN 55450 -- or --

emailed to: lake-elmo.zoning@mspmac.org

Lake Elmo Airport Joint Airport Zoning Board (JAZB)



Thank you for attending tonight!