Crystal Airport Joint Airport Zoning Board

Contraction in the second

November 16, 2022 – Meeting #6

- Chair Opening Remarks
- Approval of Minutes from October 12th Meeting
- Board Discussion of Draft Airport Zoning Ordinance Materials
- Risk Assessment Adjacent Public Parks in Zone 1
- Board Discussion of Advancing to Public Hearing
- Airport Zoning Ordinance Development Review Guideline (FCM Example)

2

• Adjourn



- Chair Opening Remarks
- Approval of Minutes from October 12th Meeting
- Board Discussion of Draft Airport Zoning Ordinance Materials
- Risk Assessment Adjacent Public Parks in Zone 1
- Board Discussion of Advancing to Public Hearing
- Airport Zoning Ordinance Development Review Guideline (FCM Example)
- Adjourn



- Chair Opening Remarks
- Approval of Minutes from October 12th Meeting
- Board Discussion of Draft Airport Zoning Ordinance Materials
- Risk Assessment Adjacent Public Parks in Zone 1
- Board Discussion of Advancing to Public Hearing
- Airport Zoning Ordinance Development Review Guideline (FCM Example)
- Adjourn



Board Discussion of Draft Airport Zoning Ordinance Materials

- November 7th, 2022 Email conversation with Jeff Alger (City of New Hope) to discuss four (4) primary comment topics:
 - 1. Grid Map Colors
 - 2. Height Limit Maps
 - 3. Signal/Radio/Electronic Facilities
 - 4. General Restrictions
- <u>November 7th, 2022</u> Phone conversation with Dan Olson (City of Crystal) to discuss four (4) primary comment topics:
 - 1. Parks
 - 2. Grid Maps
 - 3. Permit Requirements
 - 4. Zoning Board of Adjustment



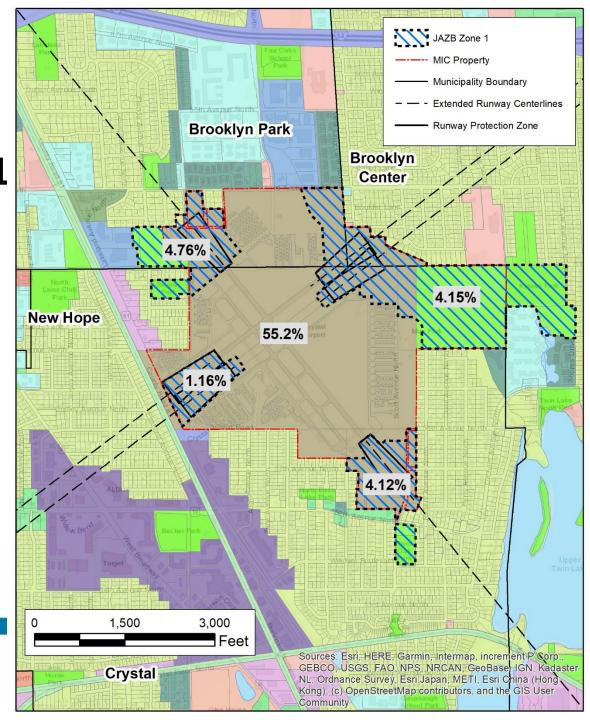
- Chair Opening Remarks
- Approval of Minutes from October 12th Meeting
- Board Discussion of Draft Airport Zoning Ordinance Materials
- Risk Assessment Adjacent Public Parks in Zone 1
- Board Discussion of Advancing to Public Hearing
- Airport Zoning Ordinance Development Review Guideline (FCM Example)
- Adjourn



JAZB Zone 1

Accident Probability Inside Zone 1

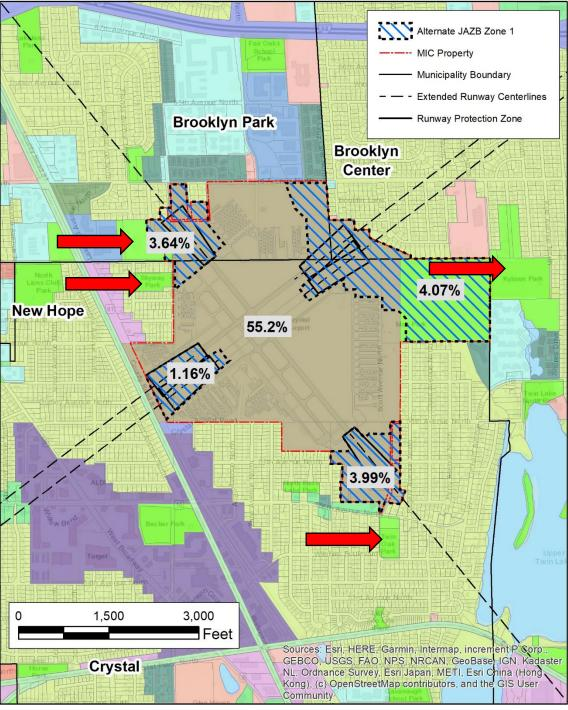
Runway	JAZB #5 Zone 1	
14	4.76%	
32	4.12%	
6L/6R	1.16%	
24L/24R	4.15%	
Total	14.19%	



JAZB Zone 1

Accident Probability Inside Zone 1

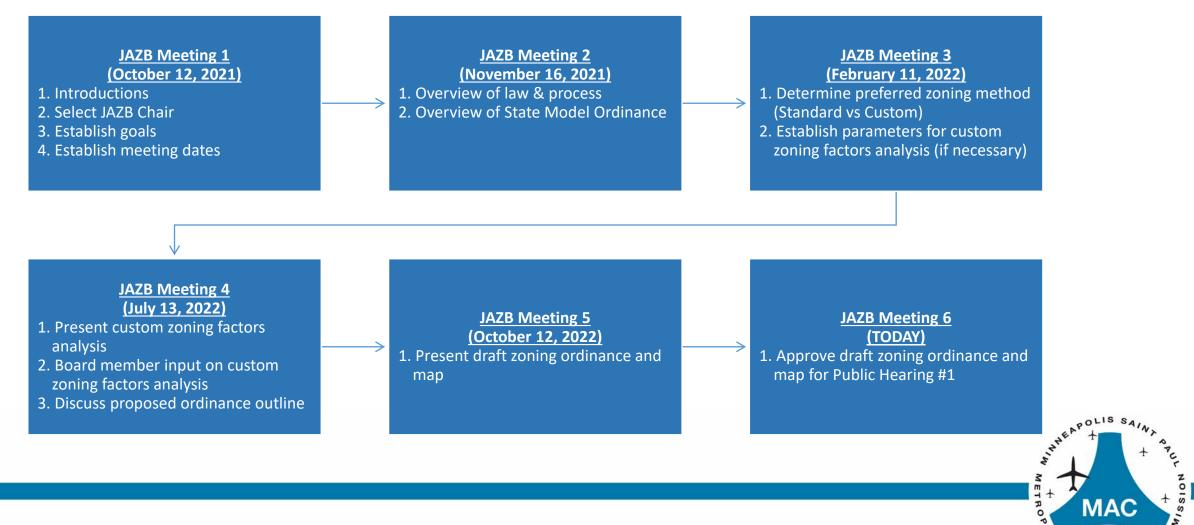
Runway	JAZB #5 Zone 1	Alternate Zone 1	Net Change
14	4.76%	3.64%	-1.12%
32	4.12%	3.99%	-0.13%
6L/6R	1.16%	1.16%	-0.00%
24L/24R	4.15%	4.07%	-0.08%
Total	14.19%	12.86%	-1.33%



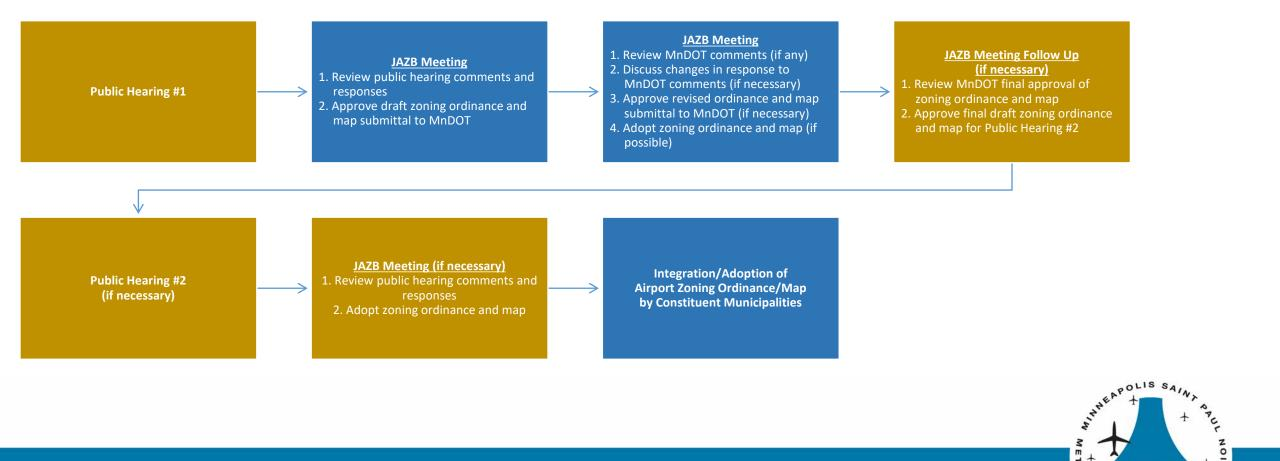
- Chair Opening Remarks
- Approval of Minutes from October 12th Meeting
- Board Discussion of Draft Airport Zoning Ordinance Materials
- Risk Assessment Adjacent Public Parks in Zone 1
- Board Discussion of Advancing to Public Hearing
- Airport Zoning Ordinance Development Review Guideline (FCM Example)
- Adjourn



Airport Zoning Procedural Steps



Airport Zoning Procedural Steps (continued)



MAC

- Chair Opening Remarks
- Approval of Minutes from October 12th Meeting
- Board Discussion of Draft Airport Zoning
 Ordinance Materials
- Risk Assessment Adjacent Public Parks in Zone 1
- Board Discussion of Advancing to Public Hearing
- Airport Zoning Ordinance Development Review Guideline (FCM Example)
- Adjourn



- Chair Opening Remarks
- Approval of Minutes from October 12th Meeting
- Board Discussion of Draft Airport Zoning
 Ordinance Materials
- Risk Assessment Adjacent Public Parks in Zone 1
- Board Discussion of Advancing to Public Hearing
- Airport Zoning Ordinance Development Review Guideline (FCM Example)
- Adjourn

